

---- Multi-use Trail ---- Sidewalk

---- Priority Bike Route

---- Mixed

---- Neighborhood Greenway

Complete Street/Road Diet

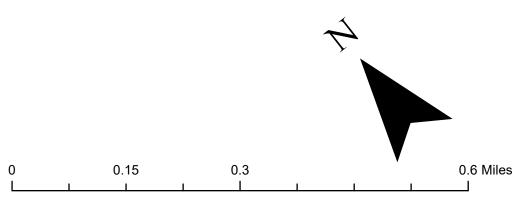
Existing Trails

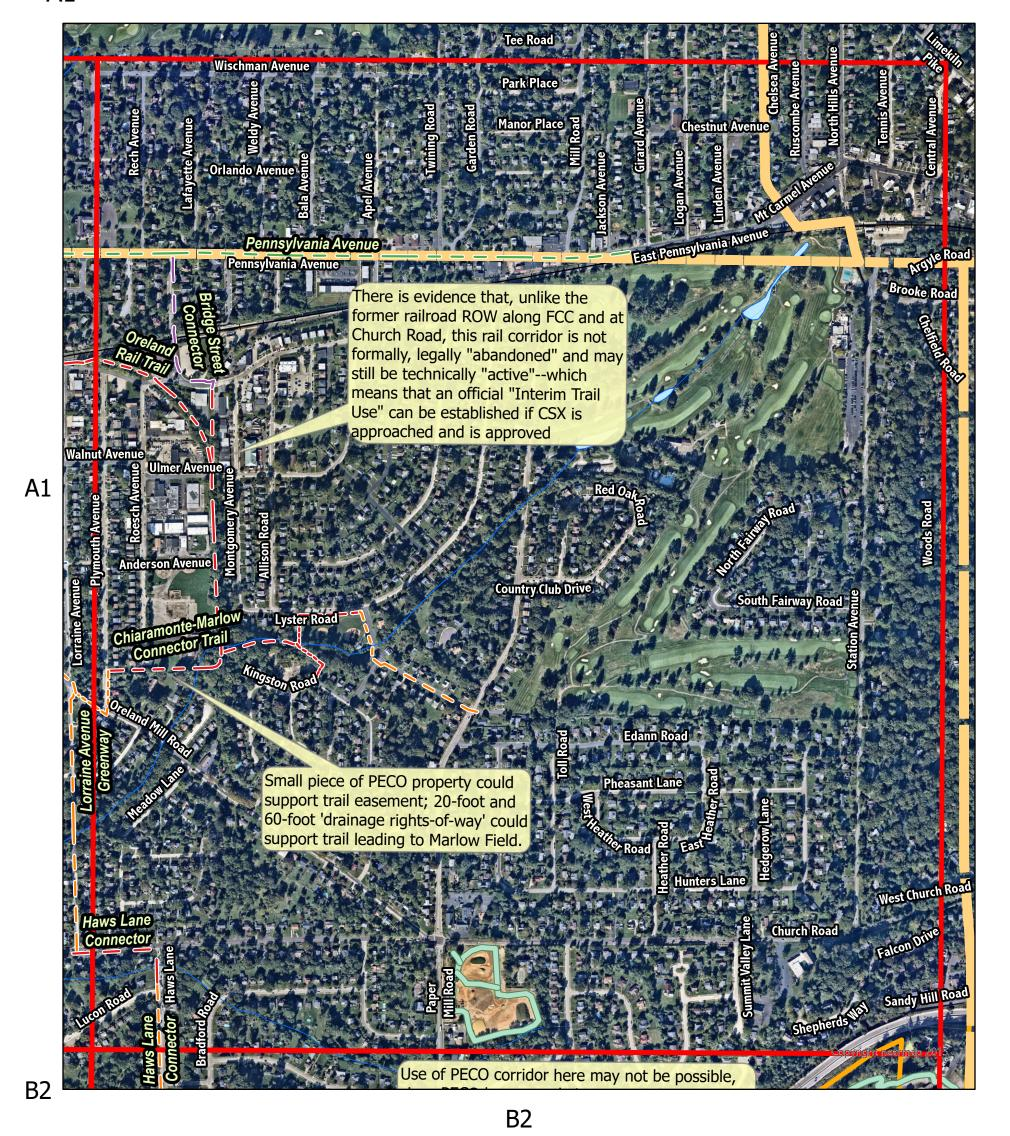
Extra\_Existing\_Springfield\_Trails

**G**rid

# Page Name: A1

Page 1 of 7



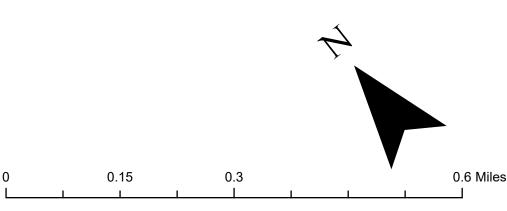


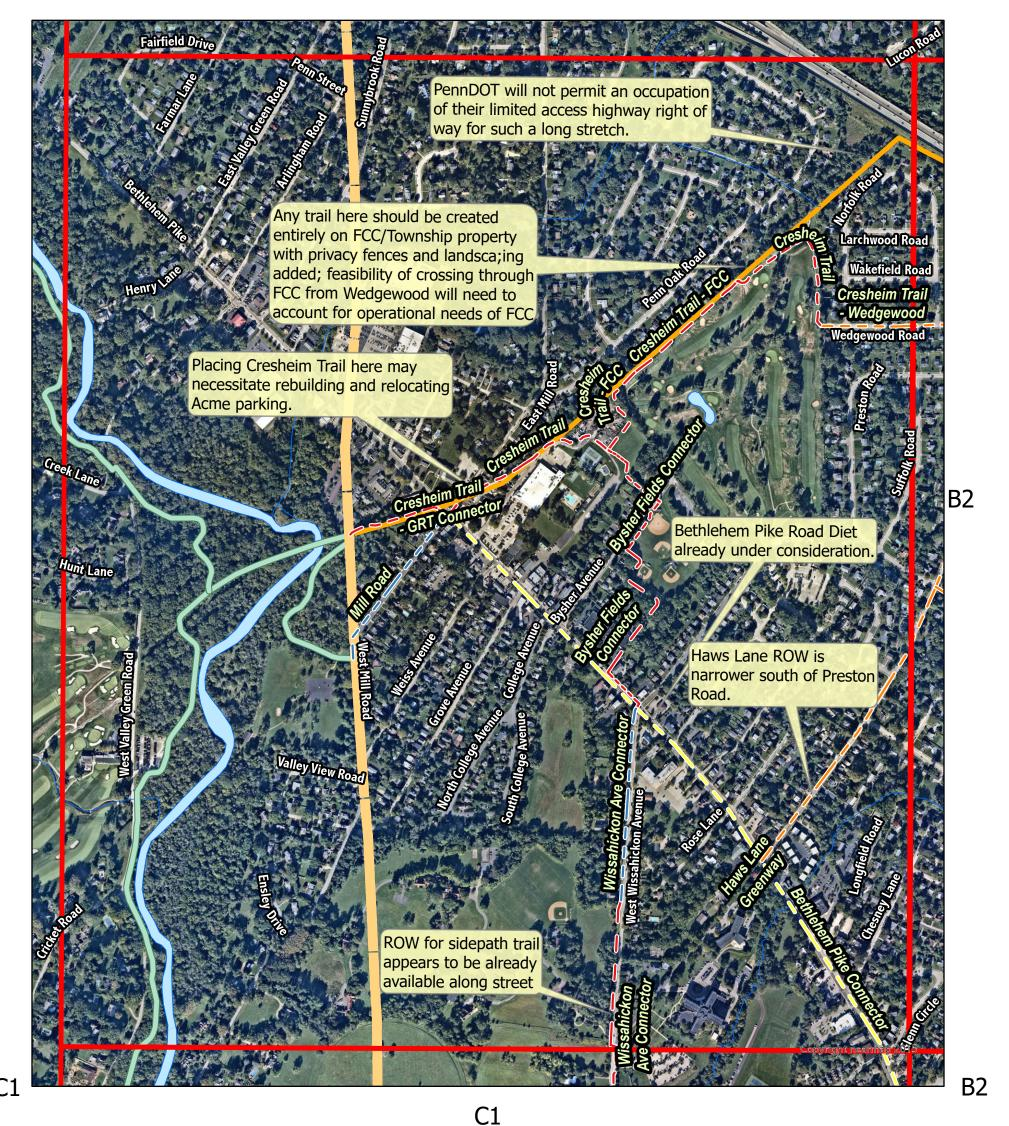
Multi-use Trail
Sidewalk
Priority Bike Route
Mixed
Neighborhood Greenway
Complete Street/Road Diet
Existing Trails
Extra\_Existing\_Springfield\_Trails

**G**rid

Page Name: A2

Page 2 of 7



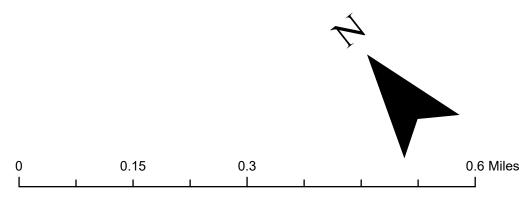


Multi-use Trail
Sidewalk
Priority Bike Route
Mixed
Neighborhood Greenway
Complete Street/Road Diet
Existing Trails
Extra\_Existing\_Springfield\_Trails

**G**rid

# Page Name: B1

Page 3 of 7





#### ---- Multi-use Trail ---- Sidewalk

---- Priority Bike Route

---- Mixed

---- Neighborhood Greenway

Complete Street/Road Diet

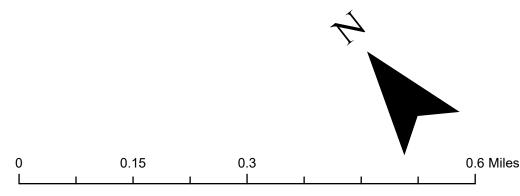
Existing Trails

Extra\_Existing\_Springfield\_Trails

**G**rid

# Page Name: B2

Page 4 of 7



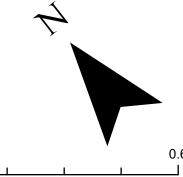


Multi-use Trail
Sidewalk
Priority Bike Route
Mixed
Neighborhood Greenway
Complete Street/Road Diet
Existing Trails
Extra\_Existing\_Springfield\_Trails

**G**rid

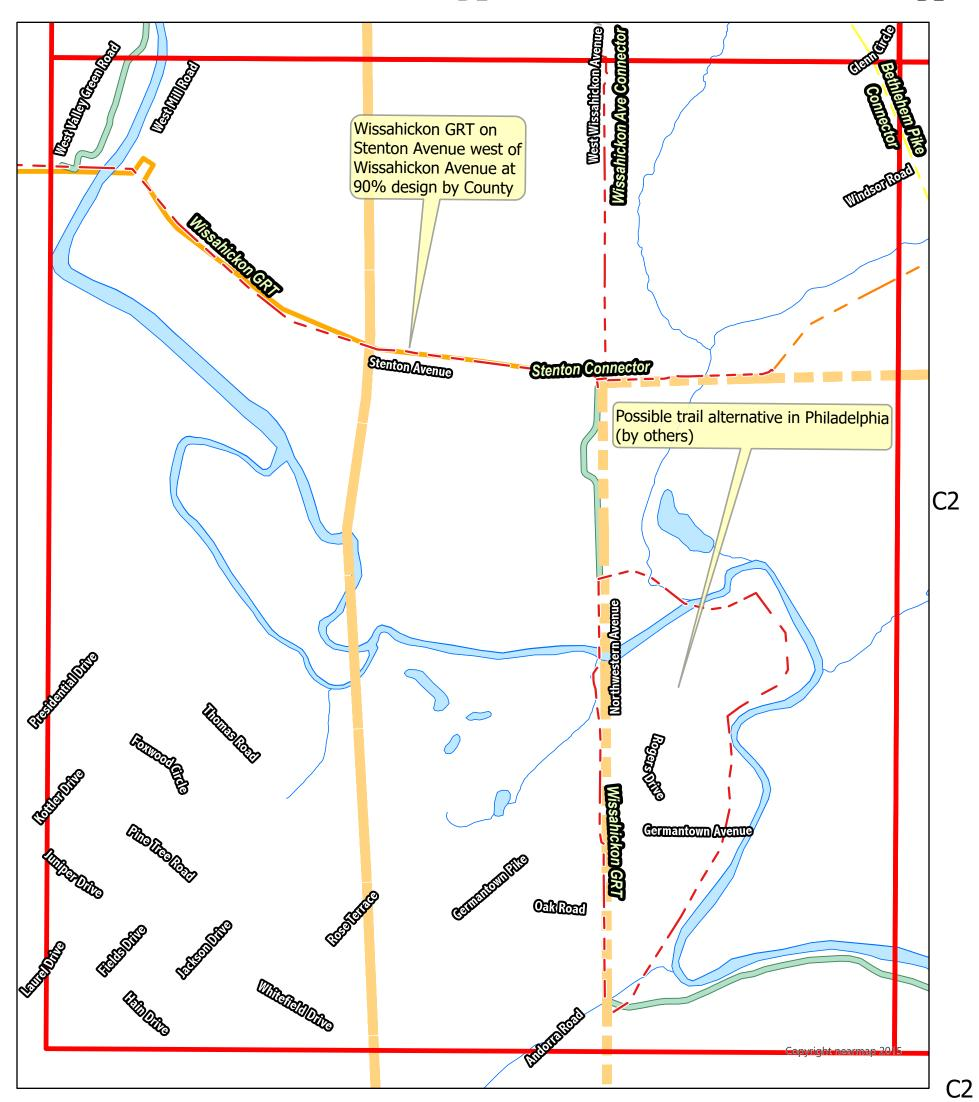
### Page Name: B3


Page 5 of 7

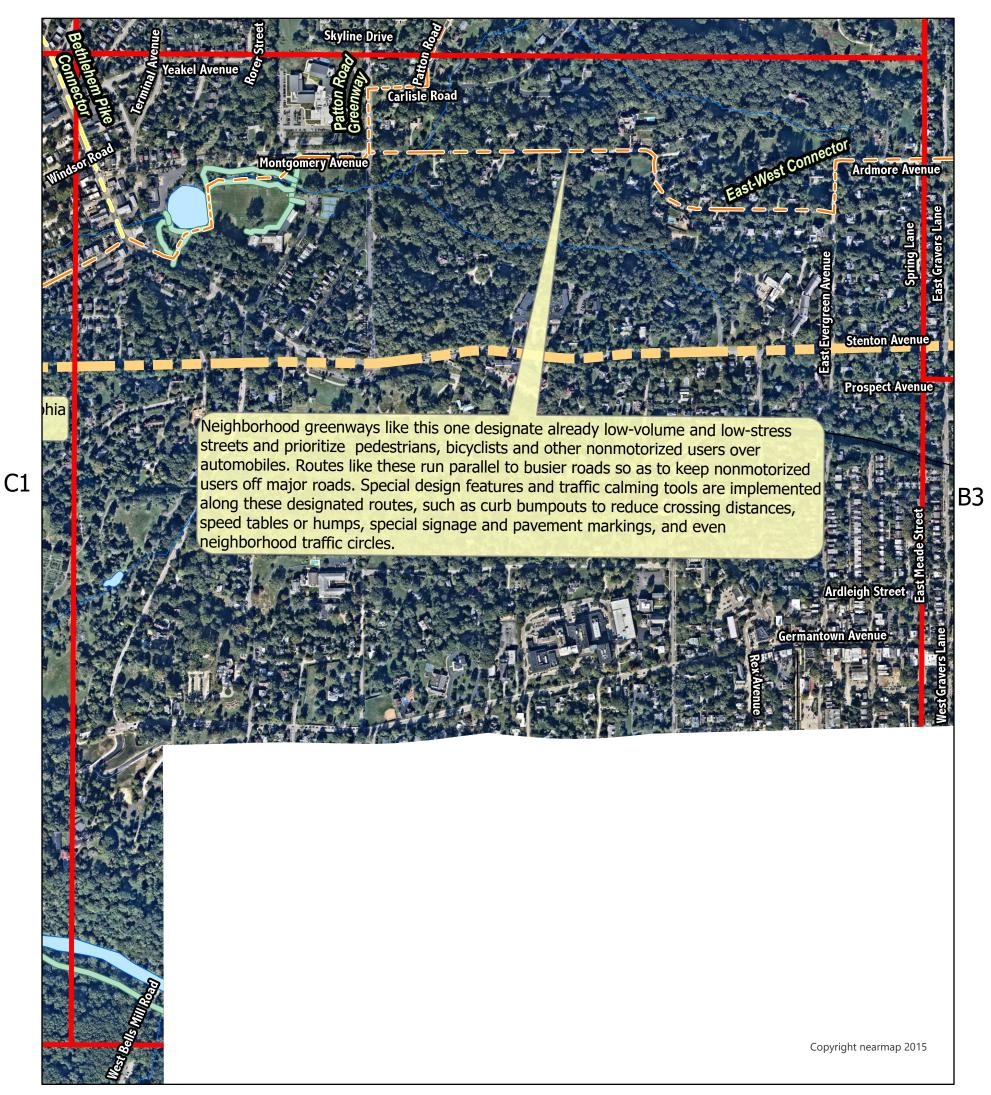


0 0.15 0.3 0.6 Miles

B1 B1







Multi-use Trail
Sidewalk
Priority Bike Route
Mixed
Neighborhood Greenway
Complete Street/Road Diet
Existing Trails
Extra\_Existing\_Springfield\_Trails

**G**rid

# Page Name: C2

Page 7 of 7

